## The Hierarchy of Scale

**HASS:** Students develop a mental map of the world by learning the major geographical divisions on Earth (place, space, environment) and where they are located in relation to Australia (space). Students learn about the hierarchy of scale by which places are defined – from the personal scale of their home to the national scale of their country (scale).

**Achievement Standard:** The students recognise that the world is divided into geographic divisions and that places can be described at different scales.



**Task:** Use our class map to label the different continents (colour our continent in brown) Remember to use a capital letter for the names of the continents, as they are proper nouns.



**Task:** Label the states, and colour our state in brown.

Locate and label our capital city

Remember to use a capital letter for the names of the states and our capital city, as they are proper nouns.

Western Australia

Tasmania

Northern Territory

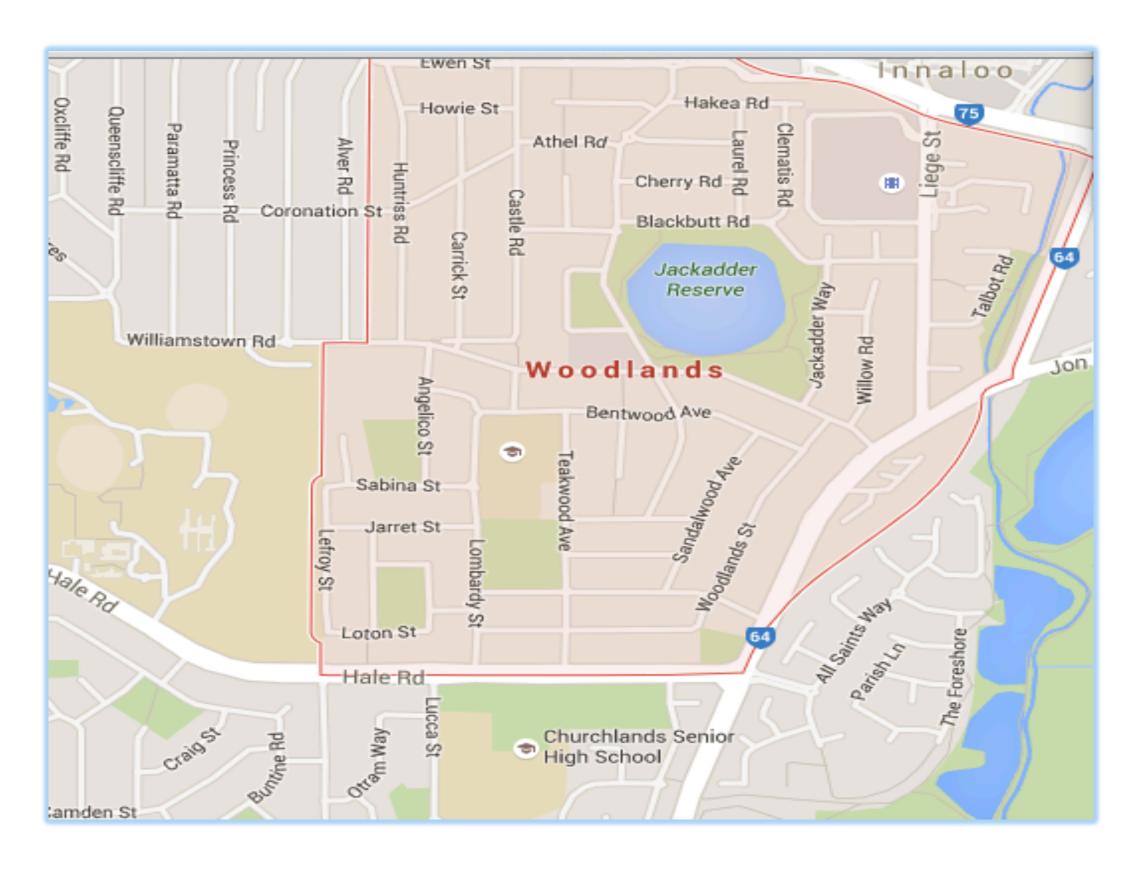
Queensland

ACT

New South Wales

South Australia

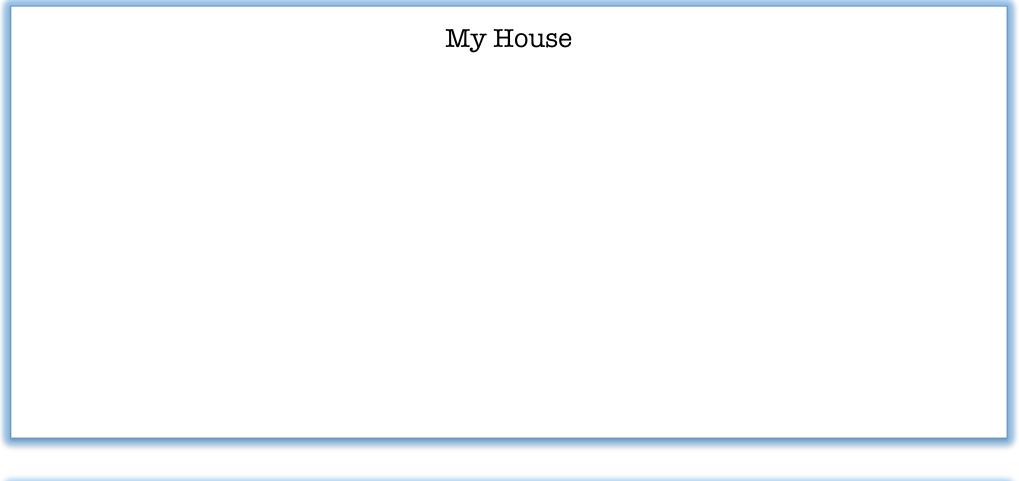
Victoria



**Task:** Place a sticker in on a street closest to yours (or your actual street)

What is the actual name of the street you live on? Label it on the street sign below






Name three of the landmarks/buildings located in our suburb 'Woodlands' use the map to help you if needed.

Jack\_\_\_\_\_

Woodlands P\_\_\_\_\_
Churchlands S\_\_\_\_\_



**Task:** Neatly cut out of the sections the scale and place them in order on the A3 pieces of paper, use the arrows to show the order of the scale.